

Maps, text & images are copyright wildwalks.com | Thanks to OSM, NASA and others for data used to generate some map layers.

Blue Mountains National Park

Are you ready to have fun?

Please ensure you and your group are well prepared and equipped for all possible hazards and delays. Check park closures, weather information and Fire Danger Rating before setting out. Optional side trips and alternate routes noted are not included in this walks overall grade, length or time estimate. Please allow extra time for resting and exploring areas of interest. The authors, staff and owners of wildwalks take care in preparing this information but will not accept responsibility for any inconvenience, loss or injury you may experience. Please take care, have fun - Happy Walking.

Getting there You can get to Echo Point Information Center (gps: -33.7321, 150.3124) by car or bus. Car: Parking fees apply in the area. This is a return walk, so you will finish back at the start.

Find up to date and more information inlcuding; travel directions, weather, park closures and walker feedback at http://wild.tl/ttsw

0 | Echo Point Information Centre

This modern building at Echo Point is a great source of information. It is open daily from 9am-5pm (except Christmas Day). There is a large range of books, maps and information about the area (and ice creams). There are toilets opposite the entrance, and mobility parking opposite. For more information, phone 1300 653 408. <u>More info.</u>

0 | Optional sidetrip to Echo Point

(90 m 4 mins) From the front of the Echo Point Visitor Center and mobility car parking area, this walk heads downhill following the 'Echo point' sign across the wide open concrete area. After about 30m the walk leads past a large concrete seat (on the left) then passes a similar seat after another 20m. Continue gently downhill towards the view for another 30m to the stunning views at the formal Echo Point lookout.

0 | Echo Point

Echo Point is the Blue Mountains' most famous and popular lookout, home to one of the best photo opportunities for the Three Sisters. Visited by over two million tourists each year, this popular spot also serves as the starting point for many great walks in the area. The lookout is well fenced, has information signs and stunning views across the valley to the Three Sisters and Mount Solitary. There are mounted binoculars and seats nearby.

0 | Echo Point Information Center

(130 m 3 mins) Turn sharp left: From the front of the visitor center, this walk heads gently uphill, following the 'Three Sister walk' sign. The walk soon passes the toilet block and veers right to pass under the stone archway and come to an intersection with a path (on the right) just past the 'Blue Mountains National Park' sign.

Continue straight: From the intersection, this walk heads along the 'Three Sisters walkway' footpath, initially keeping the metal fence to the right. The smooth concrete path leads up and over a rise then leads gently downhill for about 80m to a signposted three-way intersection.

0.13 | Optional sidetrip to Spooners Lookout

(110 m 4 mins) Turn sharp right: From the intersection, this walk follows the 'Spooners Lookout' sign down along the concrete path, initially keeping the fence to the left. The path leads gently downhill to

a signposted three-way intersection.

Continue straight: From the intersection, this walk follows the 'Spooners Lookout' arrow gently downhill along concrete path. The path leads towards the view for just over 50m to come to the fenced Spooners Lookout platform. At the end of this side trip, retrace your steps back to the main walk then Continue straight.

0.13 | Spooners Lookout

Spooners Lookout in the Blue Mountains National Park provides stunning views over the Jamison Valley to Mt Solitary and the Three Sisters. The lookout has a large seat, is well fenced, and provides filtered views for people sitting in a wheelchair

0.13 | Int of the Three Sisters Pathway and Spooners Look


(200 m 5 mins) Continue straight: From the intersection, this walk follows the 'Three Sisters 400m' arrow downhill along the concrete path, keeping the valley to the right. After about 15m the walk leads past a stone seat (on the left), with a blue tongue lizard sculpture. The walk continues gently downhill for another 60m to pass another sandstone seat (on the left). From here the path winds gently downhill for another 70m to find yet another sandstone seat (on the left). The path continues downhill for another 45m to find a clear intersection marked with a large 'Three Sisters Walk' sign. On the right is a small flat loose gravel area with two seats.

0.33 | Int of Prince Henry Cliff Track and the Three Sist

(110 m 3 mins) Continue straight: From the intersection, this walk follows the 'Three Sisters, Giant Stairway' sign moderately steeply downhill along the smooth concrete path. After about about 90m this path leads past stone seat (on the left) in a small sandstone overhang. Check the miniature cicada sculptures above the overhang. From here this walk continues downhill along the path for about 30m to find the fenced Oreades Lookout (on the right).

0.44 | Oreades Lookout

Oreades Lookout is a fenced timber platform lookout beside the Three Sisters walk. There are great views of Mount Solitary and the Jamison Valley. There are filtered views to the Three Sisters, if you are sitting in a wheelchair, or if shorter then the handrails the views are limited.





Accessibility Profile



This page is designed to give you a sense of the facilities that help improve access for people with disabilities or mobility restrictions. See tracknotes and map for navigation, point of interest and other information. See the Accessibility Details page for specific information about each facility.



5

Ľ

Parking: There are 1 designated accessible parking areas on this walk.

Toilets: There are 1 toilets on this walk.

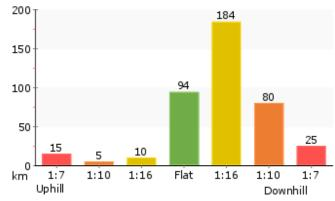
Seats: There are 5 seats on this walk. They are on average 100m apart, with a maximum gap of 150m.

Surface

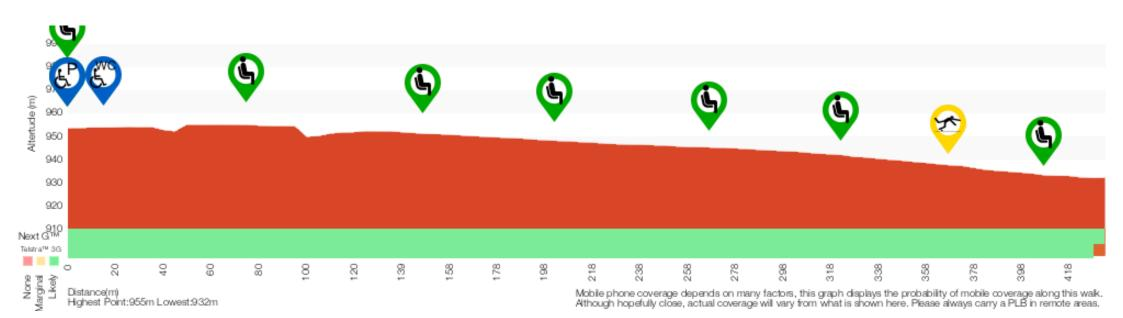
Smooth & hard surface the whole way,

Steepness

Mostly gentle slopes down to lookout with one noteable 25m section steeper than 1:12. This graph shows how steep the track is.



2	Grade 2/6 Easy track
Length	872 m Return
Time	30 mins
Quality of track	Smooth and hardened path (1/6)
Signs	Clearly signposted (1/6)
Experience Required	No experience required (1/6)
Weather	Weather generally has little impact on safety (1/6)
Infrastructure	Generally useful facilities (such as fenced cliffs and seats) (1/6)





Accessibility Details



(0m)



(0m)

Large concrete seat, no backrest. The seat is 40cm high, 1.5m deep and about 5.5m long. The height and depth vary slightly along the length.

Seat



Parking Accessible (0m)3 There are three signposted mobility parking spaces. They are 3.8m wide and 5.5 deep. Smooth gentle ramp access

from the parking area nearby facilities.



(70m)5 Seat An oval shaped seat on lookout

platform. The seat has no backrest and is 46cm high, 1.3m deep and about 2.7m long. The seat is made of timber slats with concrete ends.

Seat



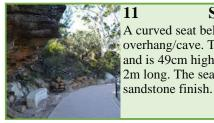
(200m)

A curved sandstone seat beside the walking track. It has no backrest and it is 55cm high, 42cm deep and about 1.9m long. The seat has a slightly rough chiselled sandstone finish.



Seat (320m)Two seats opposite a signposted

intersection on a flat loose gravel platform. They have no backrest and are 53cm high, 47cm deep and about 1.5m long. The seats have a rough chiselled sandstone finish.



Seat (410m)A curved seat below a small sandstone overhang/cave. The seat has no backrest and is 49cm high, 42cm deep and about 2m long. The seats have a chiselled



Toilet Accessible (20m)Accessible unisex toilet and parents change room. MLAK key access, although gate may be locked after hours. Toilet has hand rails, there is a basin with soap and running water, mirror and baby change table.

Seat



6 (150m)Seat A curved sandstone seat beside the walking track. It has no backrest and it is 40cm high, 52cm deep and about 3.7m long. The seat has a rough chiselled sandstone finish. There is a small statue of a lizard on the end of the seat.



(270m)Seat A curved sandstone seat beside the walking track. It has no backrest and it is 55cm high, 75cm deep and about 2.1m long. The seat has a slightly rough chiselled sandstone finish.

10

Trip Hazard (370m)A particularly steep section of path greater than 6% (less than 1:12) approximately 25m long.